

The status and challenge of global fire modelling

Article

Published Version

Creative Commons: Attribution 3.0 (CC-BY)

Open access (Review Version)

Hantson, S., Arneth, A., Harrison, S. P. ORCID: <https://orcid.org/0000-0001-5687-1903>, Kelley, D. I., Prentice, I.C., Rabin, S. S., Archibald, S., Mouillot, F., Arnold, S. R., Artaxo, P., Bachelet, D., Ciais, P., Forrest, M., Friedlingstein, P., Hickler, T., Kaplan, J. O., Kloster, S., Knorr, W., Laslop, G., Li, F., Melton, J. R., Meyn, A., Sitch, S., Spessa, A., van der Werf, G. R., Voulgarakis, A. and Yue, C. (2016) The status and challenge of global fire modelling. *Biogeosciences*, 13 (11). pp. 3359-3375. ISSN 1726-4170 doi: 10.5194/bg-13-3359-2016 Available at <https://centaur.reading.ac.uk/53498/>

It is advisable to refer to the publisher's version if you intend to cite from the work. See [Guidance on citing](#).

To link to this article DOI: <http://dx.doi.org/10.5194/bg-13-3359-2016>

Publisher: Copernicus Publications

All outputs in CentAUR are protected by Intellectual Property Rights law, including copyright law. Copyright and IPR is retained by the creators or other copyright holders. Terms and conditions for use of this material are defined in the [End User Agreement](#).

www.reading.ac.uk/centaur

CentAUR

Central Archive at the University of Reading

Reading's research outputs online



The status and challenge of global fire modelling

S. Hantson¹, A. Arneth¹, S. P. Harrison^{2,3}, D. I. Kelley^{2,3}, I. C. Prentice^{3,4}, S. S. Rabin⁵, S. Archibald^{6,7}, F. Mouillot⁸, S. R. Arnold⁹, P. Artaxo¹⁰, D. Bachelet^{11,12}, P. Ciais¹³, M. Forrest¹⁴, P. Friedlingstein¹⁵, T. Hickler^{14,16}, J. O. Kaplan¹⁷, S. Kloster¹⁸, W. Knorr¹⁹, G. Lasslop¹⁸, F. Li²⁰, S. Mangeon²¹, J. R. Melton²², A. Meyn²³, S. Sitch²⁴, A. Spessa^{25,26}, G. R. van der Werf²⁷, A. Voulgarakis²¹, C. Yue¹³.

¹ Karlsruhe Institute of Technology, Institute of Meteorology and Climate research, Atmospheric Environmental Research, 82467 Garmisch-Partenkirchen, Germany.

² School of Archaeology, Geography and Environmental Sciences (SAGES), University of Reading, Reading, UK.

³ School of Biological Sciences, Macquarie University, North Ryde, NSW 2109, Australia.

⁴ AXA Chair of Biosphere and Climate Impacts, Grand Challenges in Ecosystem and the Environment, Department of Life Sciences and Grantham Institute – Climate Change and the Environment, Imperial College London, Silwood Park Campus, Buckhurst Road, Ascot SL5 7PY, UK.

⁵ Department of Ecology & Evolutionary Biology, Princeton University, Princeton, NJ, USA.

⁶ School of Animal, Plant and Environmental Sciences, University of the Witwatersrand, Johannesburg 2050, South Africa.

⁷ Natural Resources and the Environment, CSIR, PO Box 395, Pretoria, 0001, South Africa.

⁸ UMR 5175 CEFE, CNRS/Université de Montpellier/Université Paul-Valéry Montpellier/EPHE/IRD, 1919 route de Mende, 34293 Montpellier Cedex 5, France.

⁹ Institute for Climate and Atmospheric Science, School of Earth & Environment, University of Leeds, UK.

¹⁰ Institute of Physics, University of São Paulo, Rua do Matão, Travessa R, 187, CEP05508-090, São Paulo, S.P., Brazil.

¹¹ Biological and Ecological Engineering, Oregon State University, Corvallis, OR 97331, USA.

¹² Conservation Biology Institute, 136 SW Washington Ave., Suite 202, Corvallis, OR 97333, USA.

¹³ Laboratoire des Sciences du Climat et de l'Environnement, LSCE/IPSL, CEA-CNRS-UVSQ, Université Paris-Saclay, F-91198 Gif-sur-Yvette, France.

¹⁴ Senckenberg Biodiversity and Climate Research Institute (BiK-F), Senckenberganlage 25, 60325 Frankfurt am Main, Germany.

¹⁵ College of Engineering Mathematics and Physical Sciences, University of Exeter, Exeter, United Kingdom.

¹⁶ Institute of Physical Geography, Goethe-University, Altenhöferallee 1, 60438 Frankfurt am Main, Germany.

¹⁷ Institute of Earth Surface Dynamics, University of Lausanne, 1015 Lausanne, Switzerland.

¹⁸ Max Planck Institute for Meteorology, Bundesstraße 53, 20164 Hamburg, Germany.

¹⁹ Department of Physical Geography and Ecosystem Science, Lund University, 22362Lund, Sweden.

²⁰ International Center for Climate and Environmental Sciences, Institute of Atmospheric Physics, Chinese Academy of Sciences, Beijing, China.

²¹ Department of Physics, Imperial College London, London, United Kingdom.

²² Climate Research Division, Environment Canada, Victoria, BC, V8W 2Y2, Canada.

²³ Karlsruhe Institute of Technology, Atmosphere and Climate Programme, 76344 Eggenstein-Leopoldshafen, Germany.

²⁴ College of Life and Environmental Sciences, University of Exeter, Exeter EX4 4RJ, United Kingdom.

²⁵ Department of Environment, Earth and Ecosystems, Open University, Milton Keynes, United Kingdom.

²⁶ Department Atmospheric Chemistry, Max Planck Institute for Chemistry, Mainz, Germany.

²⁷ Faculty of Earth and Life Sciences, VU University Amsterdam, De Boelelaan 1085, 1081HV, Amsterdam, The Netherlands.

Correspondence to: S. Hantson (stijn.hantson@kit.edu)



Abstract. Biomass burning impacts vegetation dynamics, biogeochemical cycling, atmospheric chemistry, and climate, with sometimes deleterious socio-economic impacts. Under future climate projections it is often expected that the risk of wildfires will increase. Our ability to predict the magnitude and geographic pattern of future fire impacts rests on our ability to model fire regimes, either using well-founded empirical relationships or process-based models with good predictive skill. A large variety of models exist today and it is still unclear which type of model or degree of complexity is required to model fire adequately at regional to global scales. This is the central question underpinning the creation of the Fire Model Intercomparison Project - FireMIP, an international project to compare and evaluate existing global fire models against benchmark data sets for present-day and historical conditions. In this paper we summarise the current state-of-the-art in fire regime modelling and model evaluation, and outline what lessons may be learned from FireMIP.

1. Introduction

Each year, about 4% of the global vegetated area is burned (Giglio et al., 2013; Randerson et al., 2012). Fire is the most important type of disturbance and as such is a key driver of vegetation dynamics (Bond et al., 2005), both in terms of succession and in maintaining fire-adapted ecosystems (Furley et al., 2008; Staver et al., 2011; Hirota et al., 2011; Rogers et al., 2015). Fires play an essential role in ecosystem functioning, species diversity, plant community structure and carbon storage. The impact fire has on the ecosystem depends on the local fire regime, including fire frequency, intensity, seasonality etc. Fire is also important through its effect on radiative forcing, biogeochemical cycling and biogeophysical effects (Bond-Lamberty et al., 2007; Bowman et al., 2009; Ward et al., 2012; Yue et al., 2015).

Global carbon dioxide emissions from biomass burning are estimated to be about 2 PgC ($P = 10^{15}$) per year of which approximately 0.6 PgC/yr comes from tropical deforestation and peat fires (van der Werf et al., 2010). This is equivalent to ca 25% of those from fossil fuel combustion (Ciais et al., 2013; Boden et al., 2013), although a significant fraction of these emissions is taken up during vegetation regrowth after fire. Together, fire significantly decreases the net carbon gain of global terrestrial ecosystems by 1.0 Pg C yr⁻¹ averaged across the 20th century (Li et al., 2014). Fire emissions are also an important driver of inter-annual variability in the atmospheric growth rate of CO₂ (van der Werf et al., 2004; van der Werf et al., 2010; Prentice et al., 2011; Guerlet et al., 2013) and a significant contribution to the atmospheric budgets of CH₄, CO and many other atmospheric constituents. As a source of aerosol (including black carbon) and ozone precursors (Voulgarakis and Field, 2015), emissions from fires contribute directly and indirectly to radiative forcing (Myhre et al., 2013; Ward et al., 2012), reducing net shortwave radiation at the surface and warming the lower atmosphere, thus affecting regional temperature, clouds, and precipitation (Tosca et al., 2010; Tosca et al., 2014; Ten Hoeve et al., 2012; Boucher et al., 2013) and regional to large-scale atmospheric circulation patterns (Tosca et al., 2013; Zhang et al., 2009). Through their impacts on ozone, and as a source of CO and other volatile organic compounds, fires also affect the atmospheric abundance of the OH radical, which determines the atmospheric lifetime of the greenhouse gas methane (Bousquet et al., 2006). In addition, ozone



83 produced from fires is directly harmful to plants, reducing photosynthesis (Pacífico et al., 2015) and fire-emitted
84 aerosol can shift the balance between diffuse and direct radiation (Mercado et al., 2009; Cirino et al., 2014).
85 Deposition of fire produced N- (Chen et al., 2010) and P-aerosols (Wang et al., 2015) can enhance productivity in
86 nutrient limited ecosystems.

87 Fire also has direct effects on human society: more than 5 million people globally were affected by the 300 major
88 fire events in the past 30 years, with economic losses of more than US\$ 50 billion (EM-DAT; <http://www.emdat.be>).
89 Air quality is regionally affected by the occurrence of fire due to increases in aerosol and ozone that are harmful to
90 human health. At a regional scale, hospitalisations and human deaths increase in major fire years (Marlier et al.,
91 2013). The degradation of air quality caused by fire is estimated to result in 260,000 to 600,000 premature deaths
92 globally each year (Johnston et al., 2012).

93 Given that fire impacts so many aspects of the earth system, there is considerable concern about what might happen
94 to fire regimes in response to projected climate changes in the 21st century. However, as the IPCC Fifth Assessment
95 Report (AR5) made clear, “There is low agreement on whether climate change will cause fires to become more or
96 less frequent in individual locations” (Settele et al., 2014). This is in large part due to the complexity of the
97 interactions and feedbacks between vegetation, people, fire and other elements of the earth system (Fig. 1), which is
98 not well represented in current Earth System Models. Fire, vegetation and climate are intimately linked: changes in
99 climate drive changes in fire as well as changes in vegetation that provides the fuels for fire, and in return fire alters
100 vegetation structure and composition, with feedbacks to climate through changing surface albedo, ecosystem
101 properties, transpiration, and as a source of CO₂, other trace gases, and aerosols, altering atmospheric composition
102 and chemistry (Ward et al., 2012). Human activities strongly affect fire regimes (Archibald et al., 2013) due to the
103 use of fire for land management, while the use of fire as a tool in the deforestation process is still occurring in the
104 tropics (e.g. Morton et al., 2008). Humans may also suppress fire directly or indirectly through land-use change
105 (Bistinas et al., 2014; Knorr et al., 2014; Andela and van der Werf, 2014). Grazing herbivores (the densities of which
106 are also often controlled by humans) can also decrease fire occurrence by reducing fuel loads (Pachzelt et al. 2015).

107 Statistical models (e.g. Moritz et al., 2012) have been used to examine the potential trajectory of changes in fire risk,
108 i.e. the possibility of fire occurring based on climate conditions and fuel availability. Fire risk is not quantitatively
109 related to area burnt, fuel consumption, or fire emissions. This prevents an assessment of feedbacks to climate
110 through fire-driven changes of land-surface properties, vegetation structure or atmospheric composition. It is
111 important to understand such feedbacks quantitatively, as they have the potential to exacerbate or ameliorate the
112 effects of future climate change on ecosystems, as well as affect the security and well-being of people.

113 In contrast to statistical models, fire-enabled dynamic global vegetation models (DGVMs) and terrestrial ecosystem
114 models (TEMs) can address some of the feedbacks between fire and vegetation. Coupling fire-enabled DGVMs with
115 climate and atmospheric chemistry models in an Earth System Model (ESM) framework allows the feedbacks
116 between fire and climate to be examined. There has been a rapid development of fire-enabled DGVMs in the past
117 two decades with many DGVMs currently including fire as a standard process. Four out of the 15 carbon-cycle
118 models in the MsTMIP (Multi-scale Synthesis and Terrestrial Model) intercomparison project, 5 out of 10 carbon-



cycle models in TRENDY (Trends in net land-atmosphere carbon exchange over the period 1980-2010), and 9 ESM in CMIP5 (fifth phase of the Coupled Model Intercomparison Project) provide fire outputs. The complexity of the fire component of these models varies enormously—from simple empirically-based schemes to predict burnt area, through models that explicitly simulate the process of ignition and fire spread, to models that incorporate fire adaptations and their impact on the vegetation response to fire. However, to date there has been no systematic comparison and evaluation of these models, and thus there is no consensus about the level of complexity required to model fire and fire-related feedbacks realistically.

The Fire Model Intercomparison Project (FireMIP), initiated in 2014, is a collaboration between fire modelling groups worldwide to address this issue. Modelling groups participating in FireMIP will run a set of common experiments to examine fire under present-day and past climate scenarios, and will conduct systematic data-model comparisons and diagnosis of these simulations with the aim of providing an assessment of the reliability of future projections of changes in fire occurrence and characteristics. Here, as a background to the FireMIP programme, we present an overview of the current state of knowledge about the drivers of global fire occurrence. We indicate how these have been treated over time in different fire models and describe the state-of-the-art fire-enabled DGVMs. Finally, we outline the FireMIP philosophy and approach to model benchmarking and evaluation.

134

135 2. The controls on fire

Fire is driven by complex interactions between climate, vegetation and people (Fig. 1), the importance of which vary depending on temporal and spatial scales. On meteorological time scales (i.e., minutes to days) and limited spatial scales (i.e. metres to kilometres), atmospheric circulation patterns and moisture advection determine the location, incidence and intensity of lightning storms that produce fire ignitions. Weather and vegetation state also determine surface wind speeds and vapour-pressure gradients, and hence the rates of fuel drying, which in turn affect the probability of combustion as well as fire spread. However, topography also affects the spread of fire: fire fronts travel faster uphill because of upward convection of heat while natural barriers such as rivers, lakes, and rocky outcrops can act as natural barriers to fire fronts.

On longer time scales (i.e., seasons to years) and larger spatial scales (i.e. regional to continental), temperature and precipitation exert a major effect on fire because these climate variables influence net primary productivity (NPP), vegetation type and the abundance, composition, moisture content, and structure of fuels. Burnt area tends to be lowest in very wet or very dry environments, and highest in areas of intermediate water availability. Related to this, burnt area is greatest at intermediate levels of NPP and decreases with both increases and decreases in productivity. These unimodal patterns along precipitation or productivity gradients emerge due to the interaction between moisture availability and productivity: dry areas have low NPP which limits fuel availability and continuity, while NPP and hence fuel loads are high in wet areas but the available fuel is generally too wet to burn. Temperature exerts an influence on the rate of fuel drying in addition to its influence on NPP. Seasonality in water availability also plays a role here: for any given total amount of precipitation, fire is more prevalent in seasonal climates because fuel



154 accumulates rapidly during the wet season and subsequently dries out. While the vegetation and fuel exert an
155 important control on fire occurrence, fire impacts vegetation distribution and structure, causing important vegetation-
156 fire feedbacks. At a local scale fires create spatial heterogeneity in fuel amount, influencing subsequent fire spread
157 and limiting fire growth.

158 While natural factors are important drivers of global fire occurrence, human influences are also pervasive. People
159 start fires, either accidentally or with a purpose, for example for forest clearance, agricultural waste burning or fire
160 management. People can also affect fire regimes through land conversion from less flammable (forest) vegetation to
161 more flammable (grassy) vegetation. The introduction of flammable invasive species is another cause of changing
162 fire occurrence. Changes in land use can also reduce fuel loads through crop harvesting, grazing and forestry. Human
163 activities lead to fragmentation of natural vegetation which affects fire spread and fires are also actively suppressed.
164 There is a unimodal statistical relationship between burnt area and population density. At extremely low population
165 densities, increasing population is associated with an increase in fire numbers and burnt area. At high population
166 densities, increasing population is associated with a decrease in burnt area. However, in general when climate and
167 vegetation factors are accounted for, there is a monotonic negative relationship between burnt area and human
168 population, i.e. burned area decreases with increasing human presence (Bistinas et al., 2014; Knorr et al., 2014). The
169 unimodal statistical relationship of burnt area with population density (and other socio-economic variables such as
170 gross domestic product, GDP, that are linked to population density) results from the co-variance of population
171 density with vegetation production and moisture. Low population densities are found in very dry or cold climates
172 where vegetation productivity and fuel loads are also minimal. High population densities are (generally) found in
173 moist environments with high vegetation productivity but where moist conditions limit fire spread.

174

175 3. History and current status of global fire modelling

176 While not explicitly representing fire occurrence, early vegetation models often included a generic treatment of
177 disturbance on plant mortality. There are two basic types of fire models that are applied in global vegetation models
178 (Fig. 2): (a) top-down “empirical models” based on statistical relationships between key variables (climate,
179 population density) and some aspect of the fire regime, usually burnt area; and (b) bottom-up “process-based
180 models” which represent small scale fire dynamics (i.e. by simulating individual fires), before scaling up to calculate
181 fire metrics for an entire grid cell. The boundaries between these two types are not rigid, however, and some models
182 combine features of both.

183 3.1 Empirical global fire models

184 The absence of global-scale fire information before remotely sensed burnt area products became available was a
185 common challenge to the development of fire models and hindered testing and parameterisation of empirical
186 algorithms. The GLOBal FIRE Model (Glob-FIRM) (Thonicke et al., 2001) was the first global fire model, based on
187 the notion that once there is sufficient combustible material burned area depends on the length of the fire season. The



188 fire season length is calculated as the summed daily “probability of fire” which is a function of the fuel moisture
 189 (approximated by the moisture in the upper soil layer), and the moisture of extinction. The functions relating
 190 moisture content, fire season length, and burnt area were calibrated using site-based observations. In addition, Glob-
 191 FIRM has a threshold value of 200 gC/m² to represent the point at which fuel becomes discontinuous and the
 192 probability of fire occurring is zero. Glob-FIRM was initially developed for inclusion in the Lund-Potsdam-Jena
 193 (LPJ) DGVM (Sitch et al., 2003), but has since been coupled into several other DGVMs (with some modifications),
 194 including the Common Land Model (Dai et al., 2003), the Community Land Model (CLM) (Levis et al., 2004), the
 195 ORganizing Carbon and Hydrology In Dynamic EcosystEms (ORCHIDEE) (Krinner et al., 2005), the Lund-
 196 Potsdam-Jena General Ecosystem Simulator (LPJ-GUESS) (Smith et al., 2001), and the Biosphere Energy-Transfer
 197 Hydrology model (BETHY) (Kelley, 2008; Kaminski et al., 2013). A simple fire model with a similar structure to
 198 Glob-FIRM, has also been included in the JSBACH global vegetation model (Reick et al., 2013).

199 Some empirical models include human impacts on fire occurrence. Typically, algorithms are used that link fire
 200 probability/frequency to both an estimate of lightning ignition and to human population density. Pechony and
 201 Shindell (2009) proposed an algorithm whereby the number of fires increases with population, levelling off at
 202 intermediate population densities and then decreasing to mimic fire suppression under high population densities
 203 (Table 1). The simulated number of fire counts are then converted into burnt area using an “expected fire size”
 204 scaling algorithm (Pechony and Shindell, 2009). The human ignition and suppression relationships described by
 205 Pechony and Shindell (2009) have been adopted by several other, both empirical and process based fire-vegetation
 206 models (Table 1). In an alternative approach, Knorr et al. (2014) used a combination of weather information (to
 207 account for fire risk) with remotely-sensed data of vegetation properties that are linked to fire-spread and information
 208 on global population density to derive burned area in a multiple-regression approach. This model has been coupled to
 209 LPJ-GUESS DGVM (Knorr et al., 2016).

210

211 3.2 Process-based global fire models

212 MC-FIRE (Lenihan et al., 1998; Lenihan and Bachelet 2015) was the first attempt to simulate fire via an explicit,
 213 process-based, Rate of Spread (RoS) model. MC-FIRE calculates whether a fire occurs in a grid cell on a given day,
 214 based on whether the grid cell is experiencing drought conditions and that the “probability of ignition and spread,” as
 215 jointly determined by the moisture of the fine fuel class and the simulated rate of spread, is greater than 50%. The
 216 rate of spread is calculated based on equations by Rothermel (1972), which represent the energy flux from a flaming
 217 front based on fuel size, moisture, and compaction. Canopy fires are initiated using the van Wagner (1993)
 218 equations. All of the grid cell is assumed to burn if a fire occurs, i.e. the original MC-FIRE was designed to simulate
 219 large, intense fires. Later work introduced functions to suppress area burned by low-intensity and/or slow-moving
 220 fires (Rogers et al., 2011). MC-FIRE inspired the development of several process-based RoS based models, and
 221 many fire-enabled DGVMs still use a similar basic framework (Table 1).



222 The Regional Fire Model (Reg-FIRM: Venevsky et al., 2002) introduced a new approach in fire modelling by
223 simulating burned area as the product of number of fires and average fire size. Reg-FIRM assumes a constant global
224 lightning ignition rate, and includes human ignitions depending on population density. It then uses the Nesterov
225 Index, an empirical relationship between weather and fire, to determine the fraction of ignitions that start fires. Every
226 fire occurring during a given day in a given grid cell is assumed to have the same properties and thus to be the same
227 size. Reg-FIRM uses a simplified form of the Rothermel (1972) equations to calculate rate of spread; these
228 effectively depend only on wind speed, fuel moisture (as approximated by near-surface soil moisture), and PFT-
229 dependent fuel bulk density. Fire duration is determined stochastically from an exponential distribution with a mean
230 of 24 hours, to account for the fact that less frequent large fires account for a disproportionate amount of the total
231 area burned. The RoS equations are used to estimate the burned surface by approximating the shape of the fire as an
232 ellipse, as suggested by van Wagner (1969).

233 The fire module in the Canadian Terrestrial Ecosystem Model (CTEM: Arora & Boer, 2005; Melton and Arora,
234 2015), uses a variant on the Reg-FIRM scheme where the pre-defined FDI approach is replaced by an explicit
235 calculation of susceptibility, which is the product of the probabilities associated with fuel, moisture, and ignition
236 constraints on fire (Table 1). Ignitions are either caused by lightning, the incidence of which varies spatially, or
237 anthropogenic. Anthropogenic ignition is constant in CTEMv1 (Arora & Boer, 2005) but varies with population
238 density in CTEMv2 (Melton and Arora, 2015). As in Reg-FIRM, fire duration is determined in such a way as to
239 incorporate the disproportionate area burned by long-lasting fires, but CTEM does this deterministically rather than
240 stochastically. CTEM includes fire suppression via a “fire extinguishing” probability to account for suppression by
241 natural and man-made barriers, as well as deliberate human suppression of fires. The fire model development in
242 CLM (Kloster et al. 2010, and Li et al., 2012; 2013) is based on the CTEM work but introduced anthropogenic
243 ignitions and suppression on fire occurrence as functions of population density. Li et al. (2013) set anthropogenic
244 ignitions and suppression also as functions gross domestic production (GDP), and introduced human suppression on
245 fire spread.

246 The SPread and InTensity of FIRE (SPITFIRE) model (Table 1) (Thonicke et al., 2010) is a RoS-based fire model
247 developed within the Lund-Potsdam-Jena (LPJ) DGVM. It is a further development of the Reg-FIRM approach, but
248 SPITFIRE uses the complete set of physical representations to calculate both rate of spread and fire intensity.
249 However, maximum fire duration is limited to four hours. Anthropogenic ignitions are a function of population
250 density as in REGFirm, although the function is regionally tuned in SPITFIRE. Fire is excluded from agricultural
251 areas but SPITFIRE effectively includes human fire suppression on other lands because human ignitions first
252 increase and then decrease with increasing population density. The SPITFIRE model has been implemented with
253 modifications in other DGVM’s, including ORCHIDEE (Yue et al., 2014), JSBACH (Lasslop et al., 2014), LPJ-
254 GUESS (Lehsten et al., 2009), and CLM-ED (Fisher et al., 2014).

255 Some fire models based on SPITFIRE, such as the Land surface Processes and eXchanges model (LPX) (Prentice et
256 al., 2011; Kelley et al., 2014) and the Lausanne-Mainz fire model (LMfire) (Pfeiffer et al., 2013), have introduced
257 further changes to the ignitions scheme. Natural ignition rates in both models are derived from a monthly lightning



climatology, as in SPITFIRE, but LPX preferentially allocates lightning to days with precipitation (which precludes burning) such that only a realistic number of days have ignition events. Similarly to LPX, LMfire limits lightning strikes to rain days, and also estimates interannual variability in lightning ignitions by scaling a lightning climatology using long-term time-series of convective available potential energy (CAPE) produced by atmosphere models. LMfire further reduces lightning ignitions based on the fraction of land already burnt, since lightning tends to strike repeatedly in the same parts of the landscape while being rare in others. LPX and LMfire also modified the treatment of anthropogenic burning relative to the original SPITFIRE. LMfire specified that the number of anthropogenic ignitions differs amongst livelihoods by distinguishing human populations into three basic categories: hunter-gatherers, pastoralists, and farmers. Each of these populations has different behaviour with respect to burning based on assumptions regarding land management goals. LPX, on the other hand, does not include human ignitions on the grounds that the supposed positive relationship of population density to fire activity is an artefact, as discussed above. Finally, LMfire accounts for the constraint on fire spread imposed by fragmentation of the burnable landscape by human land use (as well as topography) while individual fires are allowed to burn across multiple days, and fires occurring simultaneously within the same grid cell can effectively coalesce as they grow larger. Like LMfire, the HESFIRE model (Le Page et al., 2015) also focuses on the constraints on fire spread – using landscape fragmentation (due to human activities, topography, or past fire events) to determine the probability of extinction of a fire that is ignited.

Schemes to simulate anthropogenic fire associated explicitly with land-use change have also been developed. Kloster et al. (2010) include burning associated with land-use change by assuming that some fraction of cleared biomass is burned. This fraction depends on the probability of fire as mediated by moisture, such that the combusted fraction is low in wet regions (e.g. northern Europe) and high in dry regions (e.g. central Africa). Li et al. (2013) proposed an alternative scheme to model fires caused by deforestation in the tropical closed forests, in which fires depended on deforestation rate and weather/climate conditions, and were allowed to spread beyond land-type conversion regions when weather/climate conditions are favourable. When the scheme was used in their global fire model, fires due to human and lightning ignitions described in Li et al. (2012) were not used in the tropical closed forests. Li et al. (2013) also include cropland management fires, prescribing seasonal timing based on satellite observations but allowing the amount of burning to depend on the amount of post-harvest waste, population density, and gross domestic product, and fires in peatlands, depending on a prescribed area fraction of peatland distribution, climate and area fraction of soil exposed to air.

287

288 3.3 Modelling the impact of fire on vegetation and emissions

The impact of fire on vegetation operates through combustion of available fuel, plant mortality, and triggering of post-fire regeneration. There is more similarity in the treatment of fire impacts between models than many other aspects of fire.

291



292 Glob-FIRM assumes that all the aboveground litter/biomass is burnt, while subsequent models assume that only a
 293 fraction of the available fuel is burnt. In CTEM, the completeness of combustion varies by fuel class and PFT (Arora
 294 and Boer, 2005) while models such as MC-FIRE and SPITFIRE include a dynamic scheme for completeness of
 295 combustion which depends on fire characteristics and the moisture content of each fuel class (Thonicke et al., 2010;
 296 Lenihan et al., 1998).

297 Post-fire vegetation mortality is generally represented in a relatively simple way in fire-enabled DGVMs (Table 2).
 298 Glob-FIRM, CTEM, Reg-FIRM, and the models described by Li et al. (2012) and Kloster et al. (2010) use PFT-
 299 specific parameters for fractional mortality. MC-FIRE has a more explicit treatment of mortality, in which fire
 300 intensity and residence time influence tree mortality from ground fires via crown scorching and cambial damage.
 301 Canopy height relative to flame height (which is a function of fire intensity) determines the extent of crown
 302 scorching. Bark thickness, which scales with tree diameter, protects against damage to the trunk, such that thicker-
 303 barked trees have more chance of surviving a fire of a given residence time. LPJ-SPITFIRE uses a similar approach
 304 except that bark thickness scales with tree diameter, which, together with canopy height depends on woody biomass.
 305 LMfire includes a simple representation of size cohorts within each PFT, with the bark thickness scalar being defined
 306 explicitly for each size cohort. In contrast, gap-based vegetation-fire models such as LPJ-GUESS-
 307 SPITFIRE/SIMFIRE (Lehsten et al. 2009; Knorr et al. 2016) and ED-SPITFIRE (Fisher et al. 2015), explicitly
 308 simulate size cohorts within patches characterised by differential fire-disturbance histories. LPX-Mv1 (Kelley et al.,
 309 2014) incorporates an adaptive bark thickness scheme, in which a range of bark thicknesses is defined for each PFT.
 310 Since thinner-barked trees are more likely to be killed by fire, the distribution of bark thickness within a population
 311 changes in response to fire frequency and intensity.

312 LPX-Mv1 (Kelley et al., 2014) is the only model to date to incorporate an explicit fire-triggered regeneration
 313 process, through creating resprouting variants of the temperate broad-leaved and tropical broad-leaved tree PFTs.
 314 Resprouting trees are penalised by having low recruitment rates into gaps caused by fire and other disturbances.
 315 However, resprouting is only one part of the syndrome of vegetation responses to fire which include e.g. obligate
 316 seeding, serotiny, and clonal reproduction (e.g. Pausas and Keeley, 2014).

317

318 4. Objective and organization of FireMIP

319 Existing fire models have very different levels of complexity, both with respect to different aspects of the fire regime
 320 within a single model and with respect to different families of models. It is not clear what level of complexity is
 321 appropriate to simulate fire regimes globally. Given the increasing use of fire-enabled DGVMs to project the impacts
 322 of future climate changes on fire regimes and estimate fire-related climate feedbacks (e.g. Knorr et al., 2016; Kelley
 323 and Harrison, 2014; Kloster et al., 2012; Pechony and Shindell, 2010), it is important to address this question.

324 Coordinated experiments using identical forcings allow comparisons focusing on differences in performance driven
 325 by structural differences between models. The baseline FireMIP simulation will use prescribed climate, CO₂,



lightning, population density, and land use forcings from 1700 through 2013. Examination of the simulated vegetation and fire during the 20th century will allow differences between models to be quantified, and any systematic differences between types of models or with model complexity to be identified.

However, a single experiment of this type is unlikely to be sufficient to diagnose which processes cause the differences between models. Various approaches can be used for this purpose, including sensitivity experiments and parameter-substitution techniques. Similarly, the effect of model complexity can be examined by switching off specific processes. In FireMIP, experiments will be performed to study the impact of lightning, pre-industrial burned area, CO₂, nitrogen, and fire itself, between different models.

Many model intercomparison projects have shown that model predictions may show reasonably good agreement for the recent period but then diverge strongly when forced with a projected future climate scenario (e.g. Flato et al., 2013; Freidlingstein et al., 2014; Harrison et al., 2015). “Out-of-sample” evaluation is one way of identifying whether good performance under modern conditions is due to the concatenation of process tuning. Within FireMIP, we will use simulations of fire regimes for different climate conditions in the past (i.e., outside the observational era used for parameterisation and/or parameter tuning) as a further way of evaluating model performance and the causes of model-model differences.

5. Benchmarking and evaluation in FireMIP

Evaluation is integral to the development of models. Most studies describing vegetation-model development provide some assessment of the model’s predictive ability by comparison with observations (e.g. Sitch et al., 2003; Woodward and Lomas, 2004; Prentice et al., 2007). However, these comparisons often focus on the novel aspects of the model and are largely based on qualitative measures of agreement such as map comparison (e.g. Gerten et al., 2004; Arora and Boer, 2005; Prentice et al., 2011; Thonicke et al., 2010). However, they often do not track improvements or degradations in overall model performance caused by these new developments.

The concept of model benchmarking, promoted by the International Land Model Benchmarking Project (ILAMB: <http://www.ilamb.org>), is based on the idea of a comprehensive evaluation of multiple aspects of model performance against a standard set of targets using quantitative metrics. Model benchmarking has multiple functions, including (a) showing whether processes are represented correctly, (b) discriminating between models and determining which perform better for specific processes, and (c) making sure that improvements in one part of a model do not compromise performance in another (Randerson et al., 2009; Luo et al., 2012; Kelley et al., 2013). Since fire affects many inter-related aspects of ecosystem dynamics and the Earth system, with many interactions being non-linear, the latter is particularly important for fire modelling.

Kelley et al. (2013) have proposed the most comprehensive vegetation-model benchmarking system to date. This system provides a quantitative evaluation of multiple simulated vegetation properties, including primary production,



seasonal net ecosystem production, vegetation cover, composition and height, fire regime; and runoff. The benchmarks are derived from remotely sensed gridded datasets with global coverage, and site-based observations with sufficient coverage to sample a range of biomes on each continent. Data sets derived using a modelling approach that involves calculation of vegetation properties from the same driving variables as the models to be benchmarked are explicitly excluded. The target datasets in the Kelley et al. (2013) scheme allow comparisons of annual average conditions, seasonal and inter-annual variability. They also allow the impact of spatial and temporal biases in means and variability to be separately assessed. Specifically designed metrics quantify model performance for each process, and are compared to scores based on the temporal or spatial mean value of the observations and to both a “mean” and “random” model produced by bootstrap resampling of the observations.

The Kelley et al. (2013) scheme provides the starting point for model evaluation and benchmarking in FireMIP, but does not address key aspects of the coupled vegetation-fire system including the amount of above-ground biomass and/or carbon, fuel load and fuel type, soil and/or fuel moisture, the number of fire starts, fire intensity, the amount of biomass consumed in individual fires, and fire-related emissions. Global datasets of some of these properties are now available, including above-ground biomass both derived from vegetation optical depth (Liu et al., 2015) and ICESAT-GLAS LiDAR data (Saatchi et al., 2011), the European Space Agency Climate Change Initiative Soil Moisture product (Dorigo et al., 2010), the Global Fire Assimilation System biomass burning fuel consumption product, fire radiative power, and biomass-burning emissions (Kaiser et al., 2012), and fuel consumption (van Leeuwen et al., 2014). These will be incorporated into the FireMIP benchmarking scheme. The goal is to provide a sufficient and robust benchmarking scheme for evaluation of fire while ensuring that other aspects of the vegetation model can also be evaluated.

The selection of target data sets, in particular how to deal with differences between products and uncertainties, is an important issue in benchmarking. There are, for example, multiple burnt area products (e.g. GFED4, L3JRC, MCD45, and ESA MERIS: see Table 3). In addition to the fact that all of these products systematically underestimate burnt area because of difficulties in detecting small fires (Randerson et al., 2012), they differ from one another. Although all four products show a similar spatial pattern with more burnt area in the tropical savannas and less in temperate and boreal regions, L3JRC and MCD45 have a higher total burnt area than MERIS or GFED4 (Table 3). Differences between products are lower (though still substantial) in the tropical savannas than elsewhere; extra-tropical regions are the major source of uncertainty between products (Fig. 3a). The same is true for interannual variability (Fig. 3b), where differences between products are higher in regions where total burnt area is low. Most products show an increase in burnt area between 2001 and 2007 in extra-tropical regions, but there are disagreements even for the sign of regional changes (Fig. 3c). These types of uncertainties, which are also characteristic of other data sets, need to be taken into account in model benchmarking—either by focusing on regions or features which are robust across multiple products or by explicitly incorporating data uncertainties in the benchmark scores (see e.g. Hargreaves et al., 2013).

Process analyses can provide an alternative approach to model evaluation. The idea here is to identify relationships between key aspects of a system and potential drivers, based on analysis of observations, and then to determine



whether the model reproduces these relationships (see e.g. Lasslop et al., 2014; Li et al., 2014). It is important to use techniques that isolate the independent role of each potential driving variable because relationships between assumed drivers are not necessarily causally related to the response. Bistinas et al (2014) showed, for example, that burnt area increases as net primary productivity (NPP) increases and decreases as fuel moisture increases. Given that increasing precipitation increases both NPP and fuel moisture this results in a peak in fire at intermediate levels of NPP and precipitation. Population density is also strongly influenced by NPP (i.e. the capacity of the land to provide ecosystem services) and thus the apparent unimodal relationship between burnt area and population density (see e.g. Aldersley et al., 2011) is an artefact of the relationship between population density and NPP. However, when appropriate techniques are used to isolate causal relationships, the ability to reproduce these relationships establishes that the model is simulating the correct response for the right reason. Thus, process-evaluation goes a step beyond benchmarking and assesses the realism of model behaviour rather than simply model response, a very necessary step in establishing confidence in the ability of a model to perform well under substantially different conditions from present.

One goal of FireMIP is to develop modelling capacity to predict the trajectory of fire-regime changes in response to projected future climate and land-use changes. It has been repeatedly shown that vegetation and carbon-cycle models that reproduce modern conditions equally well produce very different responses to future climate change (e.g. Sitch et al., 2008; Friedlingstein et al., 2014). The interval for which we have direct observations is short and does not encompass the range of climate variability expected for the next century. Benchmarking using modern observations does not provide an assessment of whether model performance is likely to be realistic under radically different climate conditions. The climate-modelling community use records of the pre-observational era to assess how well models simulate climates significantly different from the present (Braconnot et al., 2012; Flato et al., 2013; Harrison et al., 2014; Schmidt et al., 2014; Harrison et al., 2015). FireMIP will extend this approach to the evaluation of fire-enabled vegetation models, building on the work of Brücher et al. (2014). Many data sources provide information about past fire regimes. Charcoal records from lake and mire sediments provide information about local changes in fire regimes through time (Power et al., 2010) and have been used to document spatially coherent changes in biomass burnt (Daniau et al., 2012; Marlon et al., 2008; Marlon et al., 2013). Hemispherically-integrated records of vegetation and fire changes can be obtained from records of trace gases (e.g. carbon monoxide), and markers of terrestrial productivity and biomass burning (e.g. carbonyl sulphide, ammonium ion, black carbon, levoglucosan, vanillic acid) in polar ice cores (e.g. Wang et al., 2010; Kawamura et al., 2012; Wang et al., 2012; Asaf et al., 2013; Petrenko et al., 2013; Zennaro et al., 2014). Both hemispherically-integrated and spatially-explicit records of past changes in fire will be used for model evaluation in FireMIP.

426

6. The next steps

There has been enormous progress in global fire modelling over the past 10–15 years. Knowledge about the drivers of fire has improved, and understanding of fire feedbacks to climate and the response of vegetation is improving.



Global fire models have developed from simulating burnt area only to representing all of the key aspects of the fire regime. However, there are large and to some extent arbitrary differences in the representation of key processes in process-based fire models and little is known about the consequences for model performance. While the development of fire models has been towards increasing complexity, it is still not clear whether a global fire model *needs* to represent ignition, spread, and extinction explicitly or whether it would be sufficient to just represent the emergent properties of these processes (burnt area, or fire size, season, intensity, and fire number) in models with fewer uncertain parameters. The answer to this question may depend on whether the goal is to characterize the role of fire in the climate system or to understand the interaction between fire and vegetation. Burnt area and biomass are the key outputs needed to quantify fire frequency and carbon, aerosol and reactive trace gas emissions and changes in albedo required by climate and/or atmospheric chemistry models. Empirical models may be adequate to estimate such changes. Other aspects of the fire regime are important factors with respect to the vegetation response to fire and thus may require a more explicit simulation of e.g. fire intensity and crown fires. By systematically evaluating models that use different approaches and have different levels of complexity in the treatment of processes in FireMIP, we hope to acquire new insights to guide future model development.

444

7. Acknowledgments

S. Hantson and A. Arneth acknowledge support by the EU FP7 projects BACCHUS (grant agreement no. 603445) and LUC4C (grant ag. no. 603542). This work was supported, in part, by the German Federal Ministry of Education and Research (BMBF), through the Helmholtz Association and its research programme ATMO, and the HGF Impulse and Networking fund. The MC-FIRE model development was supported by the global change research programs of the Biological Resources Division of the U.S. Geological Survey (CA 12681901,112-), the U.S. Dep. of Energy (LWT-6212306509), the U.S. Forest Service (PNW96--510 9 -2-CA), as well as funds from the Joint Fire Science Program. I. C. Prentice is supported by the AXA Research Fund under the Chair Programme in Biosphere and Climate Impacts, part of the Imperial College initiative Grand Challenges in Ecosystems and the Environment. F. Li was funded by the National Natural Science Foundation (grant agreement no. 41475099 and no. 2010CB951801). J. O. Kaplan was supported by the European Research Council (COEVOLVE 313797).

456

457



References

- Alonso-Canas, I., and Chuvieco, E.: Global burned area mapping from envisat-meris and modis active fire data, Remote Sens. Environ., in press, 2015.
- Andela, N., and van der Werf, G. R.: Recent trends in african fires driven by cropland expansion and el nino to la nina transition, Nat. Clim. Change, 4, 791-795, 2014.
- Archibald, S., Lehmann, C. E. R., Gómez-Dans, J. L., and Bradstock, R. A.: Defining pyromes and global syndromes of fire regimes, P. Natl. Acad. Sci. USA, 110, 6442-6447, 10.1073/pnas.1211466110, 2013.
- Arora, V. K., and Boer, G. J.: Fire as an interactive component of dynamic vegetation models, J. Geophys. Res.-Biogeo., 110, 2005.
- Asaf, D., Rotenberg, E., Tatarinov, F., Dicken, U., Montzka, S. A., and Yakir, D.: Ecosystem photosynthesis inferred from measurements of carbonyl sulphide flux, Nat. Geosci., 6, 186-190, 2013.
- Bistinas, I., Harrison, S., Prentice, I., and Pereira, J.: Causal relationships versus emergent patterns in the global controls of fire frequency, Biogeosciences, 11, 5087-5101, 2014.
- Boden, T., Marland, G., and Andres, R.: Global, regional, and national fossil-fuel co2 emissions, carbon dioxide information analysis center (cdiac), oak ridge national laboratory, us department of energy, oak ridge, in, 2013.
- Bond-Lamberty, B., Peckham, S. D., Ahl, D. E., and Gower, S. T.: Fire as the dominant driver of central canadian boreal forest carbon balance, Nature, 450, 89-92, 2007.
- Bond, W. J., Woodward, F. I., and Midgley, G. F.: The global distribution of ecosystems in a world without fire, New Phytol., 165, 525-538, 2005.
- Boucher, O., Randall, D., Artaxo, P., Bretherton, C., Feingold, G., Forster, P., Kerminen, V.-M., Kondo, Y., Liao, H., and Lohmann, U.: Clouds and aerosols, in: Climate change 2013: The physical science basis. Contribution of working group i to the fifth assessment report of the intergovernmental panel on climate change, Cambridge University Press, 571-657, 2013.
- Bousquet, P., Ciais, P., Miller, J. B., Dlugokencky, E. J., Hauglustaine, D. A., Prigent, C., Van der Werf, G. R., Peylin, P., Brunke, E. G., Carouge, C., Langenfelds, R. L., Lathiere, J., Papa, F., Ramonet, M., Schmidt, M., Steele, L. P., Tyler, S. C., and White, J.: Contribution of anthropogenic and natural sources to atmospheric methane variability, Nature, 443, 439-443, 2006.
- Bowman, D. M. J. S., Balch, J. K., Artaxo, P., Bond, W. J., Carlson, J. M., Cochrane, M. A., D'Antonio, C. M., DeFries, R. S., Doyle, J. C., Harrison, S. P., Johnston, F. H., Keeley, J. E., Krawchuk, M. A., Kull, C. A., Marston, J. B., Moritz, M. A., Prentice, I. C., Roos, C. I., Scott, A. C., Swetnam, T. W., van der Werf, G. R., and Pyne, S. J.: Fire in the earth system, Science, 324, 481-484, 10.1126/science.1163886, 2009.
- Braconnot, P., Harrison, S. P., Kageyama, M., Bartlein, P. J., Masson-Delmotte, V., Abe-Ouchi, A., Otto-Bliesner, B., and Zhao, Y.: Evaluation of climate models using palaeoclimatic data, Nat. Clim. Change, 2, 417-424, 2012.
- Brücher, T., Brovkin, V., Kloster, S., Marlon, J. R., and Power, M. J.: Comparing modelled fire dynamics with charcoal records for the holocene, Clim. Past, 10, 811-824, 10.5194/cp-10-811-2014, 2014.



- 495 Chen, Y., Randerson, J. T., van der Werf, G. R., Morton, D. C., Mu, M., and Kasibhatla, P. S.: Nitrogen deposition
496 in tropical forests from savanna and deforestation fires, *Global Change Biol.*, 16, 2024-2038, 2010.
- 497 Ciais, P., Sabine, C., Bala, G., Bopp, L., Brovkin, V., Canadell, J., Chhabra, A., DeFries, R., Galloway, J., and
498 Heimann, M.: Climate change 2013: The physical science basis, Contribution of Working Group I to the
499 Fifth Assessment Report of the Intergovernmental Panel on Climate Change, chapter Carbon and Other
500 Biogeochemical Cycles. Cambridge University Press, Cambridge, 2013.
- 501 Cirino, G. G., Souza, R. A. F., Adams, D. K., and Artaxo, P.: The effect of atmospheric aerosol particles and clouds
502 on net ecosystem exchange in the amazon, *Atmos. Chem. Phys.*, 14, 6523-6543, 10.5194/acp-14-6523-
503 2014, 2014.
- 504 Dai, Y., Zeng, X., Dickinson, R. E., Baker, I., Bonan, G. B., Bosilovich, M. G., Denning, A. S., Dirmeyer, P. A.,
505 Houser, P. R., Niu, G., Oleson, K. W., Schlosser, C. A., and Yang, Z.-L.: The common land model, *B.*
506 *Am. Meteorol. Soc.*, 84, 1013-1023, 10.1175/bams-84-8-1013, 2003.
- 507 Daniau, A. L., Bartlein, P. J., Harrison, S. P., Prentice, I. C., Brewer, S., Friedlingstein, P., Harrison-Prentice, T. I.,
508 Inoue, J., Izumi, K., Marlon, J. R., Mooney, S., Power, M. J., Stevenson, J., Tinner, W., Andric, M.,
509 Atanassova, J., Behling, H., Black, M., Blarquez, O., Brown, K. J., Carcaillet, C., Colhoun, E. A.,
510 Colombaroli, D., Davis, B. A. S., D'Costa, D., Dodson, J., Dupont, L., Eshetu, Z., Gavin, D. G., Genries,
511 A., Haberle, S., Hallett, D. J., Hope, G., Horn, S. P., Kassa, T. G., Katamura, F., Kennedy, L. M.,
512 Kershaw, P., Krivonogov, S., Long, C., Magri, D., Marinova, E., McKenzie, G. M., Moreno, P. I., Moss,
513 P., Neumann, F. H., Norstrom, E., Paitre, C., Rius, D., Roberts, N., Robinson, G. S., Sasaki, N., Scott, L.,
514 Takahara, H., Terwilliger, V., Thevenon, F., Turner, R., Valsecchi, V. G., Vanniere, B., Walsh, M.,
515 Williams, N., and Zhang, Y.: Predictability of biomass burning in response to climate changes, *Glob.*
516 *Biogeochem. Cycle*, 26, Gb4007, Doi 10.1029/2011gb004249, 2012.
- 517 Dorigo, W., Scipal, K., Parinussa, R., Liu, Y., Wagner, W., De Jeu, R., and Naeimi, V.: Error characterisation of
518 global active and passive microwave soil moisture datasets, *Hydrol. Earth Syst. Sc.*, 14, 2605-2616, 2010.
- 519 Fisher, R., Muszala, S., and Spessa, A.: Description of the coupled land surface-vegetation-fire model, *clm-ed-*
520 *spitfire*, 2014.
- 521 Flato, G., Marotzke, J., Abiodun, B., Braconnot, P., Chou, S., Collins, W., Cox, P., Driouech, F., Emori, S., and
522 Eyring, V.: Evaluation of climate models, in: Climate change 2013: The physical science basis.
523 Contribution of working group i to the fifth assessment report of the intergovernmental panel on climate
524 change, Cambridge University Press, 741-866, 2013.
- 525 Friedlingstein, P., Meinshausen, M., Arora, V. K., Jones, C. D., Anav, A., Liddicoat, S. K., and Knutti, R.:
526 Uncertainties in cmip5 climate projections due to carbon cycle feedbacks, *J. Climate*, 27, 511-526, 2014.
- 527 Furley, P. A., Rees, R. M., Ryan, C. M., and Saiz, G.: Savanna burning and the assessment of long-term fire
528 experiments with particular reference to zimbabwe, *Prog. Phys. Geog.*, 32, 611-634,
529 10.1177/0309133308101383, 2008.
- 530 Gerten, D., Schaphoff, S., Haberlandt, U., Lucht, W., and Sitch, S.: Terrestrial vegetation and water balance—
531 hydrological evaluation of a dynamic global vegetation model, *J. Hydrol.*, 286, 249-270, 2004.



- 532 Giglio, L., Randerson, J. T., and Werf, G. R.: Analysis of daily, monthly, and annual burned area using the fourth-
533 generation global fire emissions database (GFED4), *J. Geophys. Res.- Biogeo.*, 118, 317-328, 2013.
- 534 Guerlet, S., Basu, S., Butz, A., Krol, M., Hahne, P., Houweling, S., Hasekamp, O. P., and Aben, I.: Reduced carbon
535 uptake during the 2010 northern hemisphere summer from gosat, *Geophys. Res. Lett.*, 40, 2378-2383,
536 10.1002/grl.50402, 2013.
- 537 Hargreaves, J. C., Annan, J. D., Ohgaito, R., Paul, A., and Abe-Ouchi, A.: Skill and reliability of climate model
538 ensembles at the last glacial maximum and mid-holocene, *Clim. Past*, 9, 811-823, 10.5194/cp-9-811-2013,
539 2013.
- 540 Harrison, S. P., Bartlein, P. J., Brewer, S., Prentice, I. C., Boyd, M., Hessler, I., Holmgren, K., Izumi, K., and Willis,
541 K.: Climate model benchmarking with glacial and mid-holocene climates, *Clim. Dynam.*, 43, 671-688,
542 10.1007/s00382-013-1922-6, 2014.
- 543 Harrison, S. P., Bartlein, P. J., Izumi, K., Li, G., Annan, J., Hargreaves, J., Braconnot, P. B., and Kageyama, M.:
544 Implications of evaluation of cmip5 palaeosimulations for climate projections., *Nat. Clim. Change*, 5, 735-
545 743, 10.1038/nclimate2649, 2015.
- 546 Hirota, M., Holmgren, M., Van Nes, E. H., and Scheffer, M.: Global resilience of tropical forest and savanna to
547 critical transitions, *Science*, 334, 232-235, 10.1126/science.1210657, 2011.
- 548 Huntzinger, D. N., Schwalm, C., Michalak, A. M., Schaefer, K., King, A. W., Wei, Y., Jacobson, A., Liu, S., Cook,
549 R. B., Post, W. M., Berthier, G., Hayes, D., Huang, M., Ito, A., Lei, H., Lu, C., Mao, J., Peng, C. H., Peng,
550 S., Poulter, B., Ricciuto, D., Shi, X., Tian, H., Wang, W., Zeng, N., Zhao, F., and Zhu, Q.: The north
551 american carbon program multi-scale synthesis and terrestrial model intercomparison project – part 1:
552 Overview and experimental design, *Geosci. Model Dev.*, 6, 2121-2133, 10.5194/gmd-6-2121-2013, 2013.
- 553 Kaiser, J. W., Heil, A., Andreae, M. O., Benedetti, A., Chubarova, N., Jones, L., Morcrette, J. J., Razinger, M.,
554 Schultz, M. G., Suttie, M., and van der Werf, G. R.: Biomass burning emissions estimated with a global
555 fire assimilation system based on observed fire radiative power, *Biogeosciences*, 9, 527-554, 10.5194/bg-
556 9-527-2012, 2012.
- 557 Kaminski, T., Knorr, W., Schürmann, G., Scholze, M., Rayner, P. J., Zaehle, S., Blessing, S., Dorigo, W., Gayler, V.,
558 Giering, R., Gobron, N., Grant, J. P., Heimann, M., Hooker-Stroud, A., Houweling, S., Kato, T., Kattge,
559 J., Kelley, D., Kemp, S., Koffi, E. N., Köstler, C., Mathieu, P. P., Pinty, B., Reick, C. H., Rödenbeck, C.,
560 Schnur, R., Scipal, K., Sebal, C., Stacke, T., van Scheltinga, A. T., Vossbeck, M., Widmann, H., and
561 Ziehn, T.: The bethy/jsbach carbon cycle data assimilation system: Experiences and challenges, *J.*
562 *Geophys. Res.-Biogeo.*, 118, 1414-1426, 10.1002/jgrg.20118, 2013.
- 563 Kawamura, K., Izawa, Y., Mochida, M., and Shiraiwa, T.: Ice core records of biomass burning tracers (levoglucosan
564 and dehydroabietic, vanillic and p-hydroxybenzoic acids) and total organic carbon for past 300years in the
565 kamchatka peninsula, northeast asia, *Geochim. Cosmochim. Ac.*, 99, 317-329, 2012.
- 566 Kelley, D.: Wildfires as part of the global carbon cycle: Quantitative analysis using data assimilation., Master's
567 thesis, University of Bristol, Bristol, 2008.
- 568 Kelley, D., Prentice, I. C., Harrison, S., Wang, H., Simard, M., Fisher, J., and Willis, K.: A comprehensive
569 benchmarking system for evaluating global vegetation models, *Biogeosciences*, 10, 3313-3340, 2013.



- 570 Kelley, D., and Harrison, S.: Enhanced Australian carbon sink despite increased wildfire during the 21st century,
571 Environ. Res. Lett., 9, 104015, 2014.
- 572 Kelley, D. I., Harrison, S. P., and Prentice, I. C.: Improved simulation of fire–vegetation interactions in the land
573 surface processes and exchanges dynamic global vegetation model (lpj-mv1), Geosci. Model Dev., 7,
574 2411–2433, 10.5194/gmd-7-2411-2014, 2014.
- 575 Kloster, S., Mahowald, N. M., Randerson, J. T., Thornton, P. E., Hoffman, F. M., Levis, S., Lawrence, P. J.,
576 Feddesma, J. J., Oleson, K. W., and Lawrence, D. M.: Fire dynamics during the 20th century simulated by
577 the community land model, Biogeosciences, 7, 1877–1902, 10.5194/bg-7-1877-2010, 2010.
- 578 Kloster, S., Mahowald, N. M., Randerson, J. T., and Lawrence, P. J.: The impacts of climate, land use, and
579 demography on fires during the 21st century simulated by CLM-CN, Biogeosciences, 9, 509–525,
580 10.5194/bg-9-509-2012, 2012.
- 581 Knorr, W., Kaminski, T., Arneth, A., and Weber, U.: Impact of human population density on fire frequency at the
582 global scale, Biogeosciences, 11, 1085–1102, 10.5194/bg-11-1085-2014, 2014.
- 583 Knorr, W., Jiang, L., and Arneth, A.: Climate, CO₂, and demographic impacts on global wildfire emissions,
584 Biogeosciences, 13, 267–282, 2016.
- 585 Krinner, G., Viovy, N., de Noblet-Ducoudre, N., Ogee, J., Polcher, J., Friedlingstein, P., Ciais, P., Sitch, S., and
586 Prentice, I. C.: A dynamic global vegetation model for studies of the coupled atmosphere-biosphere
587 system, Glob. Biogeochem. Cycle, 19, 44, 10.1029/2003gb002199, 2005.
- 588 Lasslop, G., Thonicke, K., and Kloster, S.: Spitfire within the mpi earth system model: Model development and
589 evaluation, J. Adv. Model. Earth Sy., 6, 740–755, 10.1002/2013ms000284, 2014.
- 590 Le Page, Y., Morton, D., Bond-Lamberty, B., Pereira, J. M. C., and Hurtt, G.: Hesfire: A global fire model to explore
591 the role of anthropogenic and weather drivers, Biogeosciences, 12, 887–903, 2015.
- 592 Lehsten, V., Tansey, K., Balzter, H., Thonicke, K., Spessa, A., Weber, U., Smith, B., and Arneth, A.: Estimating
593 carbon emissions from African wildfires, Biogeosciences, 6, 349–360, 2009.
- 594 Lenihan, J. M., Daly, C., Bachelet, D., and Neilson, R. P.: Simulating broad-scale fire severity in a dynamic global
595 vegetation model, Northwest Sci., 72, 91–101, 1998.
- 596 Lenihan, J. and Bachelet, D. 2015. Historical Climate and Suppression Effects on Simulated Fire and Carbon
597 Dynamics in the Conterminous United States. Chapter 2, p17–30 In: Bachelet, D. and D. Turner (editors).
598 Global Vegetation Dynamics: Concepts and Applications in the MC1 Model. AGU Geophysical
599 Monographs 214.
- 600 Levis, S., Bonan, G., Vertenstein, M., and Oleson, K.: The community land model’s dynamic global vegetation
601 model (clm-dgvm): Technical description and user’s guide, NCAR Tech. Note TN-459+ IA, 50, 2004.
- 602 Li, F., Zeng, X. D., and Levis, S.: A process-based fire parameterization of intermediate complexity in a dynamic
603 global vegetation model, Biogeosciences, 9, 2761–2780, DOI 10.5194/bg-9-2761-2012, 2012.
- 604 Li, F., Levis, S., and Ward, D.: Quantifying the role of fire in the earth system—part 1: Improved global fire modeling
605 in the community earth system model (CESM1), Biogeosciences, 10, 2293–2314, 2013.



- 606 Li, F., Bond-Lamberty, B., and Levis, S.: Quantifying the role of fire in the earth system – part 2: Impact on the net
607 carbon balance of global terrestrial ecosystems for the 20th century, *Biogeosciences*, 11, 1345-1360,
608 10.5194/bg-11-1345-2014, 2014.
- 609 Liu, Y. Y., van Dijk, A. I., de Jeu, R. A., Canadell, J. G., McCabe, M. F., Evans, J. P., and Wang, G.: Recent reversal
610 in loss of global terrestrial biomass, *Nat. Clim. Change*, 2015.
- 611 Luo, Y. Q., Randerson, J. T., Abramowitz, G., Bacour, C., Blyth, E., Carvalhais, N., Ciais, P., Dalmonech, D.,
612 Fisher, J. B., Fisher, R., Friedlingstein, P., Hibbard, K., Hoffman, F., Huntzinger, D., Jones, C. D., Koven,
613 C., Lawrence, D., Li, D. J., Mahecha, M., Niu, S. L., Norby, R., Piao, S. L., Qi, X., Peylin, P., Prentice, I.
614 C., Riley, W., Reichstein, M., Schwalm, C., Wang, Y. P., Xia, J. Y., Zaehle, S., and Zhou, X. H.: A
615 framework for benchmarking land models, *Biogeosciences*, 9, 3857-3874, 10.5194/bg-9-3857-2012, 2012.
- 616 Marlier, M. E., DeFries, R. S., Voulgarakis, A., Kinney, P. L., Randerson, J. T., Shindell, D. T., Chen, Y., and
617 Faluvegi, G.: El nino and health risks from landscape fire emissions in southeast asia, *Nat. Clim. Change*,
618 3, 131-136, 2013.
- 619 Marlon, J. R., Bartlein, P. J., Carcaillet, C., Gavin, D. G., Harrison, S. P., Higuera, P. E., Joos, F., Power, M. J., and
620 Prentice, I. C.: Climate and human influences on global biomass burning over the past two millennia, *Nat.*
621 *Geosci.*, 1, 697-702, 2008.
- 622 Marlon, J. R., Bartlein, P. J., Daniau, A.-L., Harrison, S. P., Maezumi, S. Y., Power, M. J., Tinner, W., and Vanni�re,
623 B.: Global biomass burning: A synthesis and review of holocene paleofire records and their controls,
624 *Quaternary Sci. Rev.*, 65, 5-25, 10.1016/j.quascirev.2012.11.029, 2013.
- 625 Melton, J. R., and Arora, V. K.: Competition between plant functional types in the canadian terrestrial ecosystem
626 model (CTEM) v. 2.0, *Geosci. Model Dev. Discuss.*, 8, 4851-4948, 10.5194/gmdd-8-4851-2015, 2015.
- 627 Mercado, L. M., Bellouin, N., Sitch, S., Boucher, O., Huntingford, C., Wild, M., and Cox, P. M.: Impact of changes
628 in diffuse radiation on the global land carbon sink, *Nature*, 458, 1014-1017, 2009.
- 629 Moritz, M. A., Parisien, M.-A., Batllori, E., Krawchuk, M. A., Van Dorn, J., Ganz, D. J., and Hayhoe, K.: Climate
630 change and disruptions to global fire activity, *Ecosphere*, 3, art49, 2012.
- 631 Morton, D., Defries, R., Randerson, J., Giglio, L., Schroeder, W., and Van Der Werf, G.: Agricultural intensification
632 increases deforestation fire activity in amazonia, *Global Change Biol.*, 14, 2262-2275, 2008.
- 633 Myhre, G., Myhre, C., Samset, B., and Storelvmo, T.: Aerosols and their relation to global climate and climate
634 sensitivity, *Nature Education Knowledge*, 4, 7, 2013.
- 635 Pachzelt, A., Forrest, M., Rammig, A., Higgins, S. I., and Hickler, T.: Potential impact of large ungulate grazers on
636 african vegetation, carbon storage and fire regimes, *Global Ecology and Biogeography*, 24, 991-1002,
637 10.1111/geb.12313, 2015.
- 638 Pacifico, F., Folberth, G. A., Sitch, S., Haywood, J. M., Rizzo, L. V., Malavelle, F. F., and Artaxo, P.: Biomass
639 burning related ozone damage on vegetation over the amazon forest: A model sensitivity study, *Atmos.*
640 *Chem. Phys.*, 15, 2791-2804, 10.5194/acp-15-2791-2015, 2015.
- 641 Pausas, J. G., and Keeley, J. E.: Evolutionary ecology of resprouting and seeding in fire-prone ecosystems, *New*
642 *Phytol.*, 204, 55-65, 10.1111/nph.12921, 2014.



- 643 Pechony, O., and Shindell, D. T.: Fire parameterization on a global scale, *J. Geophys. Res.-Atmos.*, 114, D16115,
644 10.1029/2009jd011927, 2009.
- 645 Pechony, O., and Shindell, D. T.: Driving forces of global wildfires over the past millennium and the forthcoming
646 century, *P. Natl. Acad. Sci. USA*, 107, 19167-19170, 10.1073/pnas.1003669107, 2010.
- 647 Petrenko, V. V., Martinerie, P., Novelli, P., Etheridge, D. M., Levin, I., Wang, Z., Blunier, T., Chappellaz, J., Kaiser,
648 J., Lang, P., Steele, L. P., Hammer, S., Mak, J., Langenfelds, R. L., Schwander, J., Severinghaus, J. P.,
649 Witrant, E., Petron, G., Battle, M. O., Forster, G., Sturges, W. T., Lamarque, J. F., Steffen, K., and White,
650 J. W. C.: A 60 yr record of atmospheric carbon monoxide reconstructed from greenland firn air, *Atmos.*
651 *Chem. Phys.*, 13, 7567-7585, 10.5194/acp-13-7567-2013, 2013.
- 652 Pfeiffer, M., Spessa, A., and Kaplan, J.: A model for global biomass burning in preindustrial time: Lpj-lmfire (v1. 0),
653 *Geosci. Model Dev.*, 6, 643-685, 2013.
- 654 Power, M., Marlon, J., Bartlein, P., and Harrison, S.: Fire history and the global charcoal database: A new tool for
655 hypothesis testing and data exploration, *Palaeogeogr., Palaeoclimatol., Palaeoecol.*, 291, 52-59, 2010.
- 656 Prentice, I. C., Bondeau, A., Cramer, W., Harrison, S., Hickler, T., Lucht, W., Sitch, S., Smith, B., and Sykes, M.:
657 Dynamic global vegetation modeling: Quantifying terrestrial ecosystem responses to large-scale
658 environmental change, in: *Terrestrial ecosystems in a changing world*, edited by: Canadell, J., Pataki, D.,
659 and Pitelka, L., *Global change — the igbp series*, Springer Berlin Heidelberg, 175-192, 2007.
- 660 Prentice, I. C., Kelley, D. I., Foster, P. N., Friedlingstein, P., Harrison, S. P., and Bartlein, P. J.: Modeling fire and
661 the terrestrial carbon balance, *Global Biogeochem. Cycles*, 25, GB3005, 10.1029/2010gb003906, 2011.
- 662 Randerson, J., Chen, Y., Werf, G., Rogers, B., and Morton, D.: Global burned area and biomass burning emissions
663 from small fires, *J. Geophys. Res.-Biogeo.*, 117, 2012.
- 664 Randerson, J. T., Hoffman, F. M., Thornton, P. E., Mahowald, N. M., Lindsay, K., Lee, Y.-H., Nevison, C. D.,
665 Doney, S. C., Bonan, G., Stöckli, R., Covey, C., Running, S. W., and Fung, I. Y.: Systematic assessment
666 of terrestrial biogeochemistry in coupled climate-carbon models, *Global Change Biol.*, 15, 2462-2484,
667 10.1111/j.1365-2486.2009.01912.x, 2009.
- 668 Reick, C. H., Raddatz, T., Brovkin, V., and Gayler, V.: Representation of natural and anthropogenic land cover
669 change in mpi-esm, *J. Adv. Model. Earth Sy.*, 5, 459-482, 10.1002/jame.20022, 2013.
- 670 Rogers, B. M., Neilson, R. P., Drapek, R., Lenihan, J. M., Wells, J. R., Bachelet, D., and Law, B. E.: Impacts of
671 climate change on fire regimes and carbon stocks of the u.S. Pacific northwest, *J. Geophys. Res.-Biogeo.*,
672 116, G03037, 10.1029/2011jg001695, 2011.
- 673 Rogers, B. M., Soja, A. J., Goulden, M. L., and Randerson, J. T.: Influence of tree species on continental differences
674 in boreal fires and climate feedbacks, *Nat. Geosci.*, advance online publication, 10.1038/ngeo2352, 2015.
- 675 Rothmel, R. C.: A mathematical model for predicting fire spread in wildland fuels, *USFS*, 1972.
- 676 Roy, D. P., Boschetti, L., Justice, C. O., and Ju, J.: The collection 5 modis burned area product — global evaluation
677 by comparison with the modis active fire product, *Remote Sens. Environ.*, 112, 3690-3707, 2008.
- 678 Saatchi, S. S., Harris, N. L., Brown, S., Lefsky, M., Mitchard, E. T. A., Salas, W., Zutta, B. R., Buermann, W.,
679 Lewis, S. L., Hagen, S., Petrova, S., White, L., Silman, M., and Morel, A.: Benchmark map of forest



- 680 carbon stocks in tropical regions across three continents, *P. Natl. Acad. Sci. USA*, 108, 9899-9904,
681 10.1073/pnas.1019576108, 2011.
- 682 Schmidt, G. A., Annan, J. D., Bartlein, P. J., Cook, B. I., Guilyardi, E., Hargreaves, J. C., Harrison, S. P., Kageyama,
683 M., LeGrande, A. N., Konecky, B., Lovejoy, S., Mann, M. E., Masson-Delmotte, V., Risi, C., Thompson,
684 D., Timmermann, A., Tremblay, L. B., and Yiou, P.: Using palaeo-climate comparisons to constrain future
685 projections in cmip5, *Clim. Past*, 10, 221-250, 10.5194/cp-10-221-2014, 2014.
- 686 Settele, J., Scholes, R., Betts, R., Bunn, S., Leadley, P., Nepstad, D., Overpeck, J. T., and Taboada, M. A.: Terrestrial
687 and inland water systems, in: *Climate change 2014: Impacts, adaptation, and vulnerability. Part a: Global*
688 *and sectoral aspects. Contribution of working group ii to the fifth assessment report of the*
689 *intergovernmental panel on climate change*, edited by: Field, C. B., Barros, V. R., Dokken, D. J., Mach, K.
690 J., Mastrandrea, M. D., Bilir, T. E., Chatterjee, M., Ebi, K. L., Estrada, Y. O., Genova, R. C., Girma, B.,
691 Kissel, E. S., Levy, A. N., MacCracken, S., Mastrandrea, P. R., and L.L., W., Cambridge University Press,
692 Cambridge, 271-359, 2014.
- 693 Sitch, S., Smith, B., Prentice, I. C., Arneth, A., Bondeau, A., Cramer, W., Kaplan, J. O., Levis, S., Lucht, W., Sykes,
694 M. T., Thonicke, K., and Venevsky, S.: Evaluation of ecosystem dynamics, plant geography and terrestrial
695 carbon cycling in the lpj dynamic global vegetation model, *Global Change Biol.*, 9, 161-185, DOI
696 10.1046/j.1365-2486.2003.00569.x, 2003.
- 697 Sitch, S., Huntingford, C., Gedney, N., Levy, P. E., Lomas, M., Piao, S. L., Betts, R., Ciais, P., Cox, P.,
698 Friedlingstein, P., Jones, C. D., Prentice, I. C., and Woodward, F. I.: Evaluation of the terrestrial carbon
699 cycle, future plant geography and climate-carbon cycle feedbacks using five dynamic global vegetation
700 models (dgvms), *Global Change Biol.*, 14, 2015-2039, 10.1111/j.1365-2486.2008.01626.x, 2008.
- 701 Smith, B., Prentice, I. C., and Sykes, M. T.: Representation of vegetation dynamics in the modelling of terrestrial
702 ecosystems: Comparing two contrasting approaches within european climate space, *Global Ecol.*
703 *Biogeogr.*, 10, 621-637, 10.1046/j.1466-822X.2001.t01-1-00256.x, 2001.
- 704 Staver, A. C., Archibald, S., and Levin, S. A.: The global extent and determinants of savanna and forest as alternative
705 biome states, *Science*, 334, 230-232, 10.1126/science.1210465, 2011.
- 706 Tansey, K., Gregoire, J. M., Defourny, P., Leigh, R., Pekel, J. F. O., van Bogaert, E., and Bartholome, E.: A new,
707 global, multi-annual (2000-2007) burnt area product at 1 km resolution, *Geophys. Res. Lett.*, 35,
708 10.1029/2007gl031567, 2008.
- 709 Ten Hoen, J. E., Jacobson, M. Z., and Remer, L. A.: Comparing results from a physical model with satellite and in
710 situ observations to determine whether biomass burning aerosols over the amazon brighten or burn off
711 clouds, *J. Geophys. Res.-Atmos.*, 117, 2012.
- 712 Thonicke, K., Venevsky, S., Sitch, S., and Cramer, W.: The role of fire disturbance for global vegetation dynamics:
713 Coupling fire into a dynamic global vegetation model, *Global Ecol. Biogeogr.*, 10, 661-677, 2001.
- 714 Thonicke, K., Spessa, A., Prentice, I. C., Harrison, S. P., Dong, L., and Carmona-Moreno, C.: The influence of
715 vegetation, fire spread and fire behaviour on biomass burning and trace gas emissions: Results from a
716 process-based model, *Biogeosciences*, 7, 1991-2011, 10.5194/bg-7-1991-2010, 2010.



- 717 Tosca, M., Randerson, J., Zender, C., Flanner, M., and Rasch, P.: Do biomass burning aerosols intensify drought in
718 equatorial asia during el nino?, *Atmos. Chem. Phys.*, 10, 3515-3528, 2010.
- 719 Tosca, M., Randerson, J., and Zender, C.: Global impact of smoke aerosols from landscape fires on climate and the
720 hadley circulation, *Atmos. Chem. Phys.*, 13, 5227-5241, 2013.
- 721 Tosca, M., Diner, D., Garay, M., and Kalashnikova, O.: Observational evidence of fire-driven reduction of cloud
722 fraction in tropical africa, *J. Geophys. Res.-Atmos.*, 119, 8418-8432, 2014.
- 723 van der Werf, G. R., Randerson, J. T., Collatz, G. J., Giglio, L., Kasibhatla, P. S., Arellano, A. F., Olsen, S. C., and
724 Kasischke, E. S.: Continental-scale partitioning of fire emissions during the 1997 to 2001 el nino/la nina
725 period, *Science*, 303, 73-76, 10.1126/science.1090753, 2004.
- 726 van der Werf, G. R., Randerson, J. T., Giglio, L., Collatz, G. J., Mu, M., Kasibhatla, P. S., Morton, D. C., DeFries, R.
727 S., Jin, Y., and van Leeuwen, T. T.: Global fire emissions and the contribution of deforestation, savanna,
728 forest, agricultural, and peat fires (1997-2009), *Atmos. Chem. Phys.*, 10, 11707-11735, DOI 10.5194/acp-
729 10-11707-2010, 2010.
- 730 van Leeuwen, T. T., van der Werf, G. R., Hoffmann, A. A., Detmers, R. G., Rücker, G., French, N. H. F., Archibald,
731 S., Carvalho Jr, J. A., Cook, G. D., de Groot, W. J., Hély, C., Kasischke, E. S., Kloster, S., McCarty, J. L.,
732 Pettinari, M. L., Savadogo, P., Alvarado, E. C., Boschetti, L., Manuri, S., Meyer, C. P., Siegert, F.,
733 Trollope, L. A., and Trollope, W. S. W.: Biomass burning fuel consumption rates: A field measurement
734 database, *Biogeosciences*, 11, 7305-7329, 10.5194/bg-11-7305-2014, 2014.
- 735 van Wagner, C.: Prediction of crown fire behavior in two stands of jack pine, *Can. J. forest res.*, 23, 442-449, 1993.
- 736 Venevsky, S., Thonicke, K., Sitch, S., and Cramer, W.: Simulating fire regimes in human-dominated ecosystems:
737 Iberian peninsula case study, *Global Change Biol.*, 8, 984-998, 2002.
- 738 Voulgarakis, A., and Field, R. D.: Fire influences on atmospheric composition, air quality and climate, *Current*
739 *Pollution Reports*, 1-12, 2015.
- 740 Wang, R., Balkanski, Y., Boucher, O., Ciais, P., Penuelas, J., and Tao, S.: Significant contribution of combustion-
741 related emissions to the atmospheric phosphorus budget, *Nat. Geosci.*, 8, 48-54, 10.1038/ngeo2324, 2015.
- 742 Wang, Z., Chappellaz, J., Park, K., and Mak, J. E.: Large variations in southern hemisphere biomass burning during
743 the last 650 years, *Science*, 10.1126/science.1197257, 2010.
- 744 Wang, Z., Chappellaz, J., Martinerie, P., Park, K., Petrenko, V., Witrant, E., Emmons, L. K., Blunier, T.,
745 Brenninkmeijer, C. A. M., and Mak, J. E.: The isotopic record of northern hemisphere atmospheric carbon
746 monoxide since 1950: Implications for the co budget, *Atmos. Chem. Phys.*, 12, 4365-4377, 10.5194/acp-
747 12-4365-2012, 2012.
- 748 Ward, D., Kloster, S., Mahowald, N., Rogers, B., Randerson, J., and Hess, P.: The changing radiative forcing of
749 fires: Global model estimates for past, present and future, *Atmos. Chem. Phys.*, 12, 2012.
- 750 Woodward, F., and Lomas, M.: Vegetation dynamics—simulating responses to climatic change, *Biol. Rev.*, 79, 643-
751 670, 2004.
- 752 Yue, C., Ciais, P., Cadule, P., Thonicke, K., Archibald, S., Poulter, B., Hao, W. M., Hantson, S., Mouillot, F.,
753 Friedlingstein, P., Maignan, F., and Viovy, N.: Modelling the role of fires in the terrestrial carbon balance



754 by incorporating spitfire into the global vegetation model orchidee – part 1: Simulating historical global
755 burned area and fire regimes, *Geosci. Model Dev.*, 7, 2747-2767, 10.5194/gmd-7-2747-2014, 2014.
756 Yue, C., Ciais, P., Zhu, D., Wang, T., Peng, S. S., and Piao, S. L.: How past fire disturbances have contributed to the
757 current carbon balance of boreal ecosystems?, *Biogeosciences Discuss.*, 12, 14833-14867, 2015.
758 Zennaro, P., Kehrwald, N., McConnell, J. R., Schüpbach, S., Maselli, O. J., Marlon, J., Vallelonga, P., Leuenberger,
759 D., Zangrando, R., Spolaor, A., Borrotti, M., Barbaro, E., Gambaro, A., and Barbante, C.: Fire in ice: Two
760 millennia of boreal forest fire history from the greenland neem ice core, *Clim. Past*, 10, 1905-1924,
761 10.5194/cp-10-1905-2014, 2014.
762 Zhang, Y., Fu, R., Yu, H., Qian, Y., Dickinson, R., Silva Dias, M. A. F., da Silva Dias, P. L., and Fernandes, K.:
763 Impact of biomass burning aerosol on the monsoon circulation transition over amazonia, *Geophys. Res.*
764 *Lett.*, 36, L10814, 10.1029/2009gl037180, 2009.

765

766

767

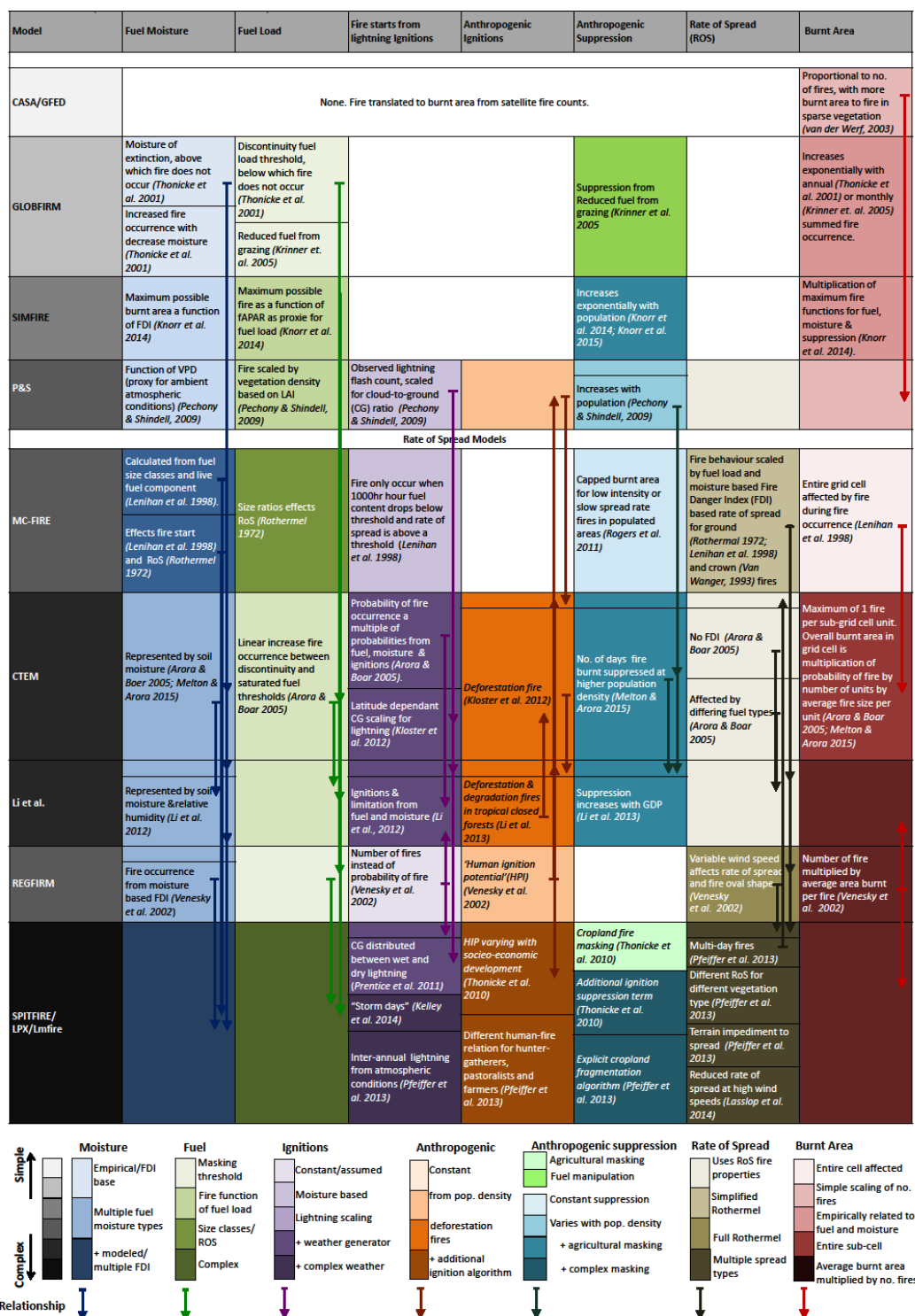


768 Tables

769 Table 1: Representation of fire processes in fire-enabled DGVM. The intensity of the colour represents the
 770 complexity of the description of the process. Shades of grey describe the complexity of the model as a whole: light
 771 grey being the simplest; black being the most complex. Blue represents the complexity of description of moisture
 772 control on fire susceptibility ranging from: simple statistical relationships/ fire danger indices (FDIs) of fuel as a
 773 whole (light blue); description of moisture in multiple fuel size classes; fully modelled or specifically chosen FDIs
 774 for specific fuel moisture (dark blue). Green represents the complexity of fuel controlled fire susceptibility: simple
 775 masking at a specified fuel threshold (light green); fuel structure effects on ignition probability and rate of spread;
 776 and complex modelling of fuel bulk density (dark green). Purple shows complexity of natural ignition schemes: no
 777 specified/ assumed ignitions (white); constant ignition source (light purple); simple relationship with fuel moisture;
 778 prescribed ignitions - normally through lightning climatology inputs; prescribed lightning with additional scaling for
 779 e.g. latitude dependent cloud-ground lightning (CG); daily distributed lightning via a weather generator; and with
 780 additional complex ignition simulation (dark purple). Orange represents anthropogenic ignitions: none (white);
 781 constant background ignition source (light orange); human population density varying ignitions based on a 'human
 782 ignition potential' (HIP) and/or gross domestic product (GDP); inclusion of additional, complex human ignition
 783 schemes such as pre-historic human behaviour (dark orange). Cyan and lime green represent inclusion of human
 784 ignitions suppression and agriculture: none (white); constant suppression (light cyan); increasing suppression with
 785 population (medium cyan); simple agricultural masking of fire (light lime green); fuel load manipulation from
 786 agriculture (lime green); a mix of agricultural and ignition suppression (dark cyan). Italicize text under 'human
 787 ignitions' and 'human suppression' denote models where the combined influence of human ignitions and suppression
 788 result in a unimodal description of fire relative to population density. Brown shows complexity of the calculation of
 789 fire sizes, typically through a rate of spread model (RoS): None (white); simplified RoS model to obtain fire
 790 properties (light brown); simplified RoS to model individual fires; full Rothermel RoS; multiple RoS models (dark
 791 brown). Red show complexity of the calculation of the overall burnt area: the entire cell is affected by fire (light red);
 792 constant scaling of the number of fires to burnt area depending on vegetation type; scaling based on moisture and
 793 fuel type; entirety of a subcell affected; and scling of number of fires by fire size calculated by RoS model. Arrows
 794 demonstrate the exchange of components between models. Arrows start in the model containing the original process
 795 description.

796

797





799 Table 2: Representation of the impacts of fire in fire-enabled DGVMs. Intensity of colour indicates the complexity of
 800 the description of the component. Green indicates complexity of the representation of fire impacts. Red describes the
 801 complexity of the description of atmospheric fluxes from fire: flux is equivalent to all consumed biomass (light red);
 802 consumption based on biomass specific combustion parameters; inclusion of PFT combustion parameters; process
 803 based; biomass/PFT parameterized process-based (dark red). Blue represents the complexity of carbon fluxes to
 804 other carbon pools: no additional fluxes (white); non-combusted dead carbon flux (light blue); carbon fluxes based
 805 on fire spread properties; fire-adapted vegetation carbon retention (dark blue). Orange represents complexity of
 806 simulated mortality processes: parameterized mortality (yellow); mortality from crown and cambial damage (light
 807 orange); additional root damage mortality (dark orange). Brown represents complexity of plant adaptation to fire
 808 when mortality processes are included: mortality based on a grid cell's 'average plant' properties of fire resistant
 809 traits (light brown); PFT based average traits; inclusion and height cohorts; inclusion of dynamic/complex adaptations
 810 such as resprouting (RS)(dark brown). Arrows demonstrate the exchange of components between models, starting in
 811 the model containing the original description.

812

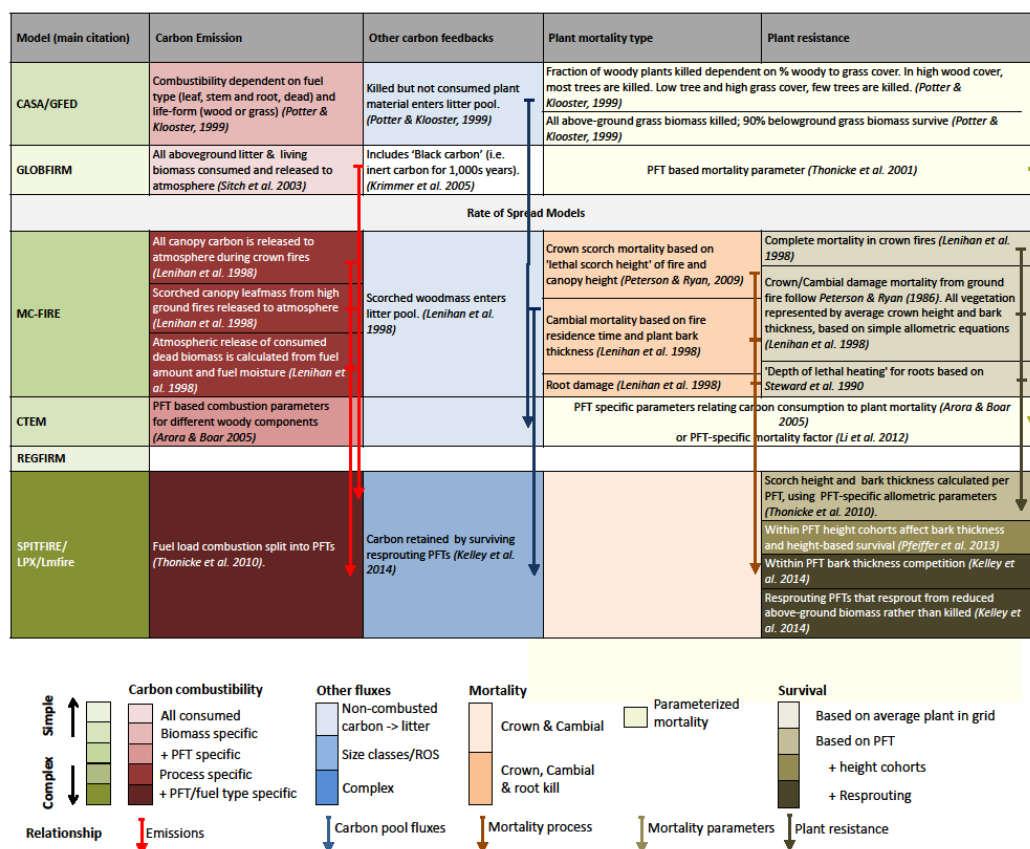


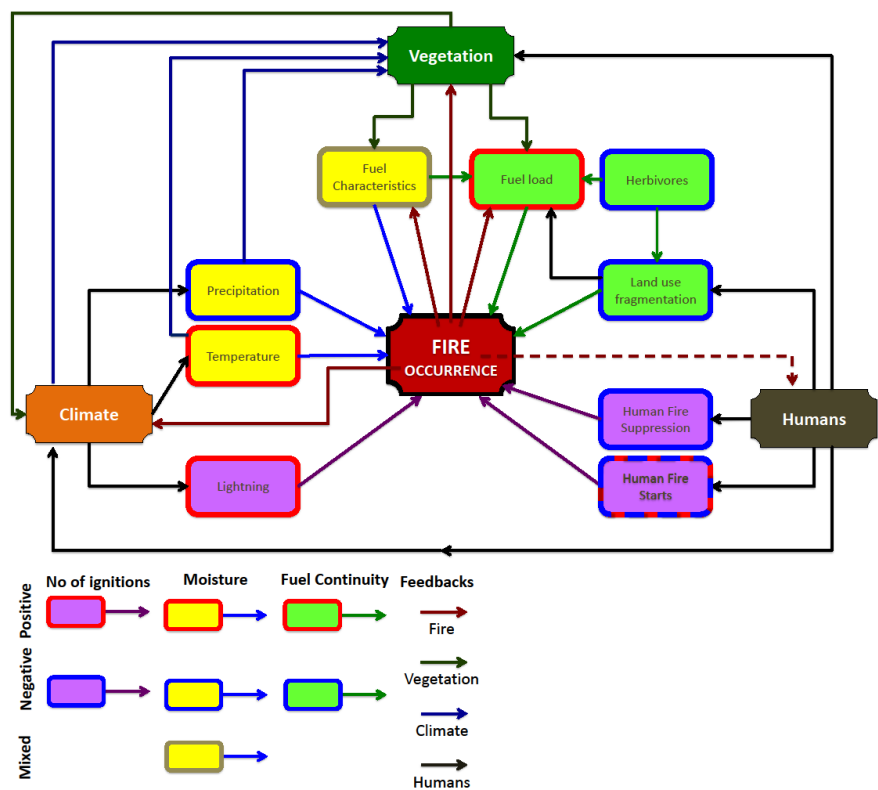


Table 3: Overview of the burnt area (BA) products used for the intercomparison and their characteristics.

	GFED4	L3JRC	MCD45A1	ESA MERIS
Temporal Resolution	Daily (2001 - present)	Burn date (day)	Burn date (day)	Twice weekly
Spatial Resolution	0.25°	1km	500m	300m
Period covered	1997-present	2001-2006	2001-present	2006-2008
Mean BA (Mha)	346.8	398.9	360.4	368.3
Reference	Giglio et al. (2013)	Tansey et al. (2008)	Roy et al. (2008)	Alonso-Canas and Chuvieco (2015)

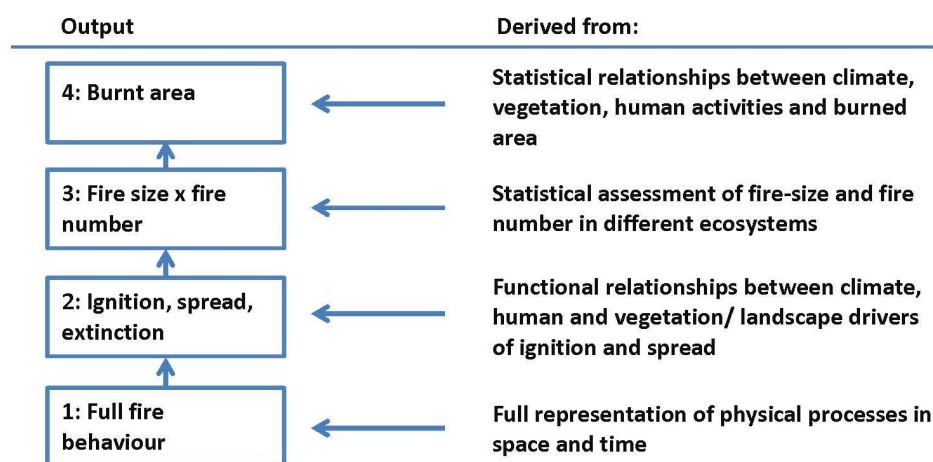


817 **Figures**
818



819
820
821 Fig. 1: Summary of the interactions between the controls on fire occurrence on coarse scales. Green boxes show
822 controls influencing fuel; blue influencing moisture; and purple influencing ignitions. Red box indicates positive
823 influence on fire; blue a negative influence, and brown a mixed response. Brown arrows indicate interactions
824 between people and other controls; dark green between vegetation and other controls; and dark blue from climate.
825 Red arrows show feedback from fire.

826
827



828

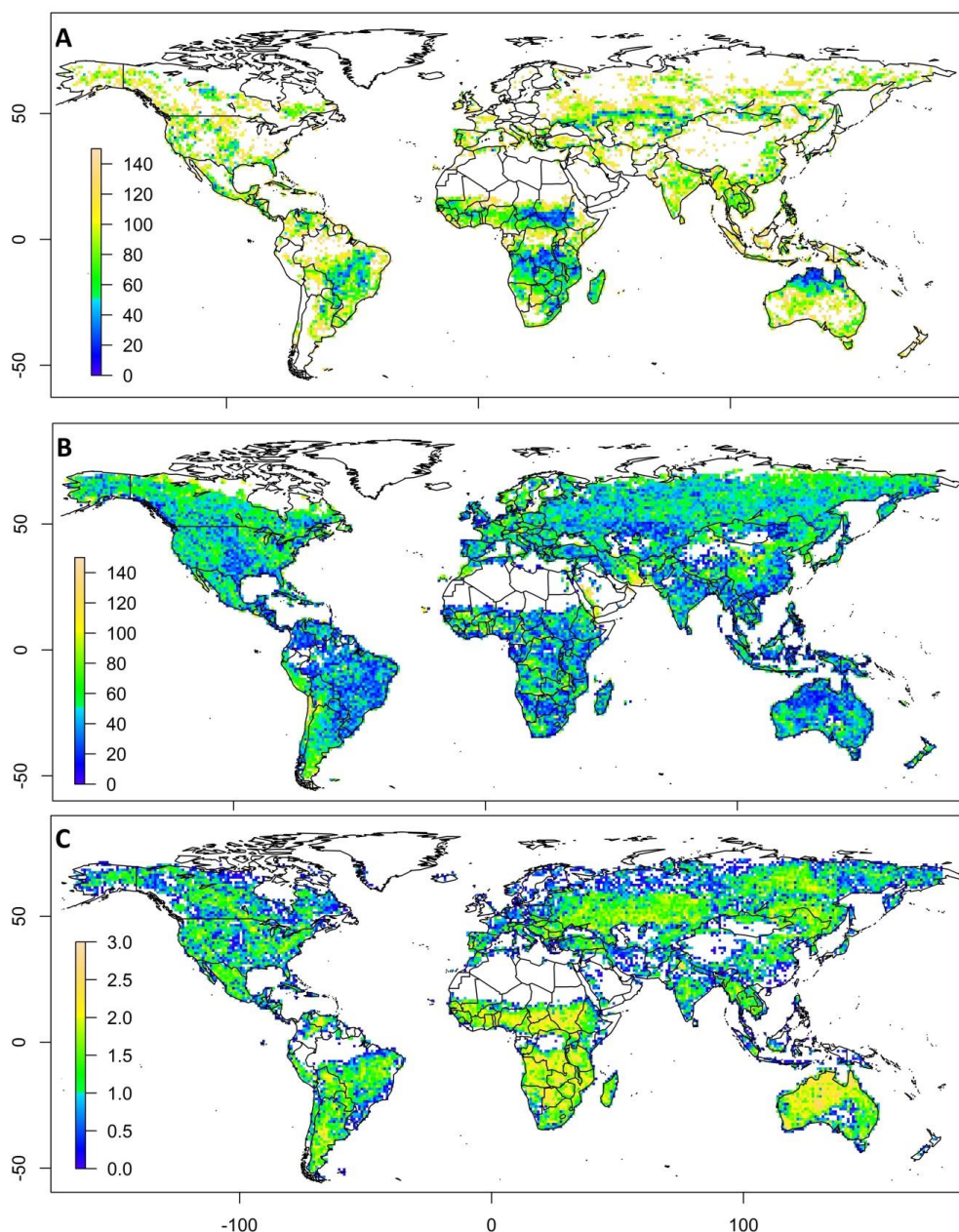
829 Fig. 2: Summarising the levels of model complexity required to derive different aspects of global fire regimes.
 830 Outputs from models functioning at level 1 can be used to derive higher-level outputs, but it is not possible to work
 831 backwards (i.e. empirical relationships between burnt area and environmental drivers will not allow for assessment
 832 of changes in fire number and fire size). Currently there are fire routines in global DGVMs that represent all of these
 833 levels of complexity (see Table 1), and it remains to be decided how much detail is required.

834

835



836



837

838 Fig. 3: Coefficient of variation (%) characterizing a) inter-product variability in mean burnt area; b) the inter product
 839 variability of the interannual variability in burned area; and c) the interproduct variability of the slope of temporal
 840 trends (2001-2007). Plots a) and b) are based on all four burnt area products (GFED4, MCD45, L3JRC, ESA
 841 MERIS) whereas plot c) is based on three products and does not include the MERIS data because it is currently only
 842 available for 3 years, see Table 3.